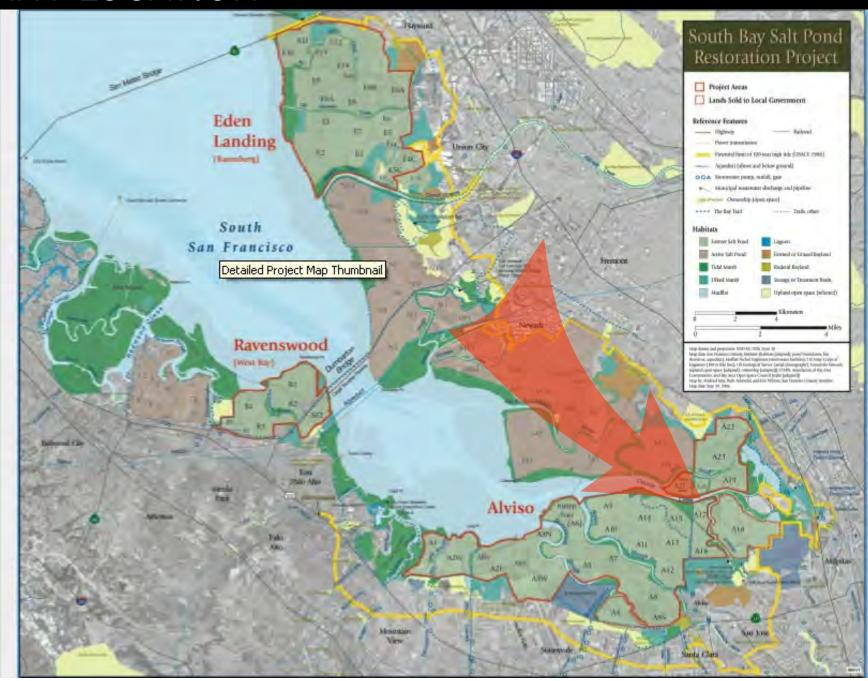


Carollo Engineers
Skidmore, Owings & Merrill LLP
Hargreaves Associates
Brown & Caldwell
Bay Area Economics



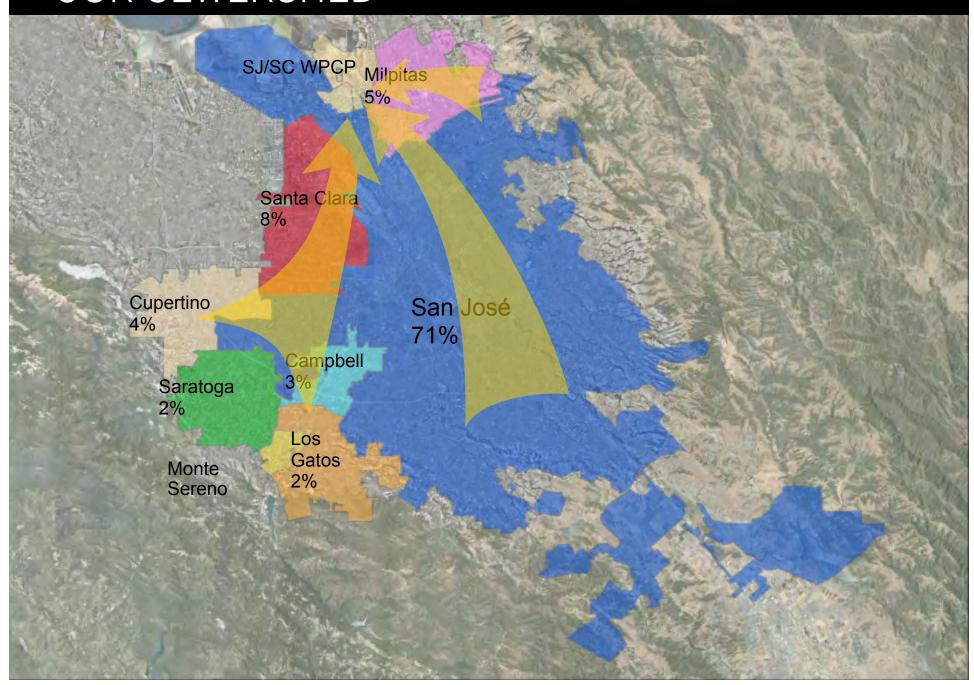


## PLANT LOCATION



### PLANT LOCATION Newark Fremont AMTRAK SJ/SC Milpitas WPCP **Bay Trail** 880 Alviso Mountain View 237 North Light Rail San José 101 Sunnyvale Santa Clara


## OUR SEWERSHED




## WASTEWATER OPERATIONS



## OUTFALL TO THE BAY



## RECYCLED WATER



## **DRIVERS**



Aging Infrastructure



**Population Growth** 



New & Stricter Regulations

## GOALS

## operational

Result in a reliable, flexible Plant that can respond to changing conditions.



### economical

Maximize economic benefits for customers through cost-effective options.



#### environmental

Improve habitat and minimize impacts to the local and global environment.



### social

Maximize community benefits through improved aesthetics and recreational uses.



## CURRENT LAND USES



### COMMON AREAS OF INTEREST



### FUTURE OPERATIONS AREA



## CURRENT BIOSOLIDS TREATMENT AREA



### FUTURE OPERATIONS AREA



### FUTURE LAND USES - REDUCED BIOSOLIDS



## SEA-LEVEL RISE



100 YEAR SEA LEVEL RISE ESTIMATE

100 YEAR SEA LEVEL RISE


### EXISTING HABITATS



### AGENCY COORDINATION

#### **FEDERAL**







#### **STATE**







#### **LOCAL**








### LOCAL AND REGIONAL PLANNING








## RENEWABLE ENERGY FIELD





## LIGHT INDUSTRIAL









## MARSH / MUD FLAT




# WETLANDS




## RIPARIAN



# LAKES EFFLUENT POND




## UPLANDS



# PARKS



# TRAILS



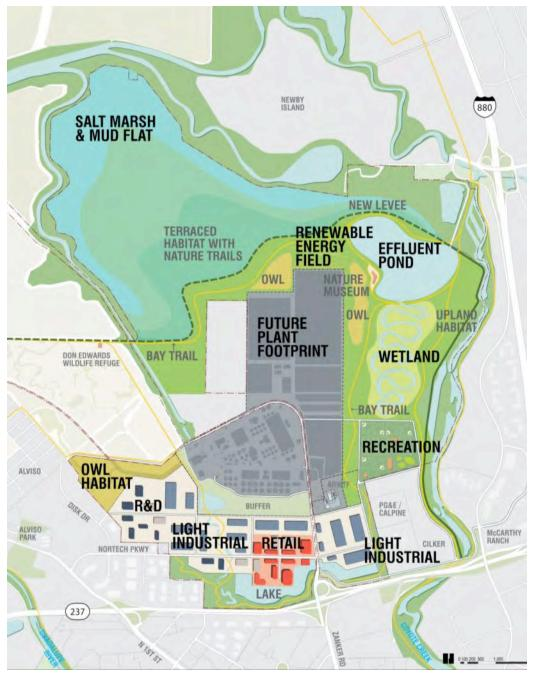
## EDUCATION CENTER



## **ECONOMIC BENEFITS**

- Jobs
- Revenue
- Regional economic vitality

#### BACK TO THE BAY



#### **Key Features:**

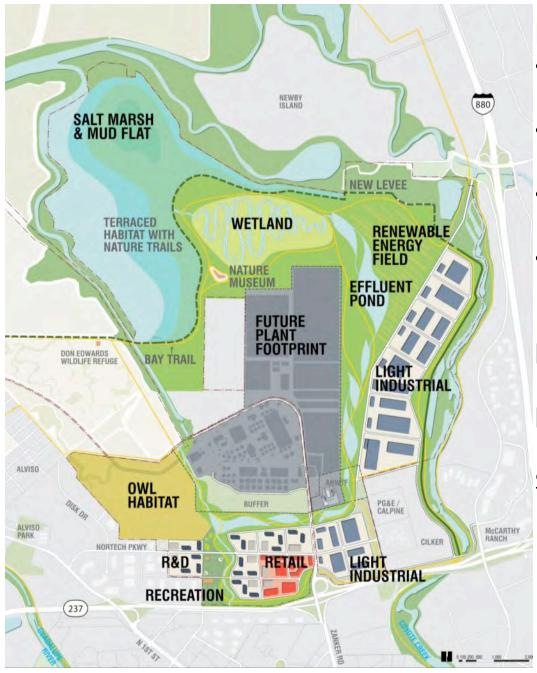
- Development is focused along Hwy 237
- Lake Feature between Hwy 237 and development
- •Shoreline levee located close to Plant operations
- Owl habitat is located in three different locations

**Economic Uses – 300 AC** 

**Environmental Uses – 1420 AC** 

Social Uses - 70 AC

#### NECKLACE OF LAKES



#### **Key Features:**

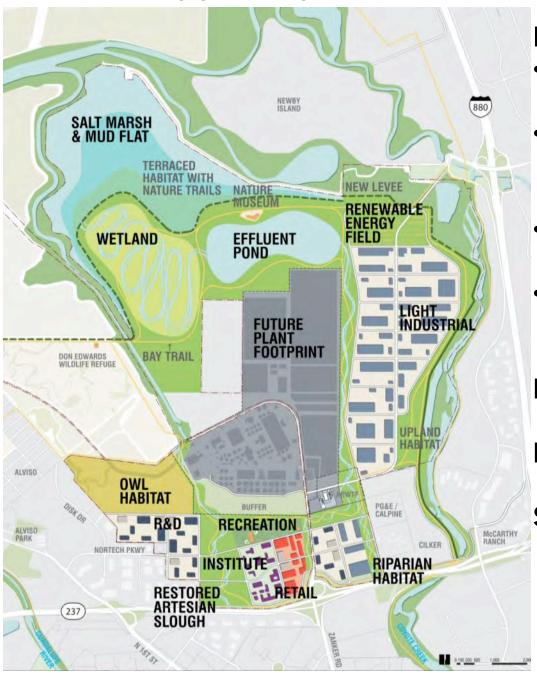
- Development is located along Hwy 237 and backlands
- Effluent Pond is broken up and located throughout the site
- Shoreline levee away from Plant operations
- Owl habitat is located in one location

**Economic Uses – 400 AC** 

**Environmental Uses – 1420 AC** 

Social Uses - 40 AC

#### RIPARIAN CORRIDOR



#### **Key Features:**

- Development is located along Hwy 237 and backlands
- Three riparian corridors (creeks) move throughout the site
- Shoreline levee furthest away from Plant operations
- Owl habitat is located in one location

**Economic Uses – 500 AC** 

**Environmental Uses – 1290 AC** 

Social Uses – 40 AC

## PROJECT TIMELINE

